

Poinciana Parkway Extension Project Development & Environment Study

Nicole Gough, Dewberry Mary Brooks, Quest Corporation of America Clif Tate, Kimley-Horn and Associates — August 15, 2018 —

Poinciana Parkway Extension PD&E Study

This meeting, project, or study is being conducted without regard to race, color, national origin, age, sex, religion, disability or family status. Persons wishing to express their concerns relative to compliance by the Central Florida Expressway Authority (CFX) with Title VI may do so by contacting:

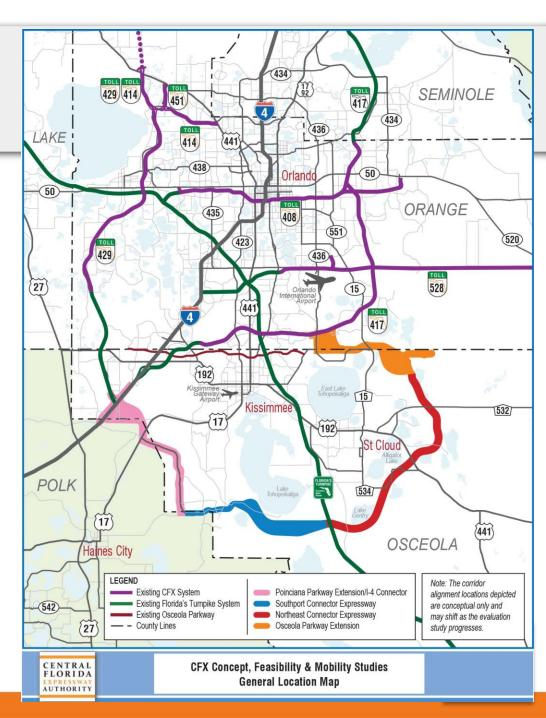
> Mary Brooks Public Involvement Coordinator 4974 ORL Tower Road Orlando, FL 32807 407-802-3210 Projectstudies@CFXway.com

All inquiries or complaints will be handled according to CFX procedure and in a prompt and courteous manner.



Background

- 2005 Osceola County Comprehensive Plan: New corridors around growth boundary
- 2012 Osceola County Expressway Authority (OCX): 2040 Master Plan
- **2016** FDOT designated OCX "beltway" as SR 538
- 2016 Poinciana Parkway Connected to US 17/92
- March 2018 CFX finished Feasibility Studies
 - Authorized Poinciana Parkway Extension PD&E study
- July 2018 PD&E Study began



Advisory Group Roles

Environmental

- <u>Natural environment</u> analysis;
- Special advisory resource;
- Providing <u>environmental impact</u> input on project alternatives;
- Local knowledge, issues and concerns <u>regarding environmental</u> <u>impacts</u>.

Project

- <u>Mobility</u> analysis;
- Special advisory resource;
- Providing input on project alternatives;
- Local knowledge, issues and concerns.



Feasibility Study Public Involvement: Environmental & Project Advisory Groups

EAG – July 2017 & January 2018









PAG – July 2017 & February 2018







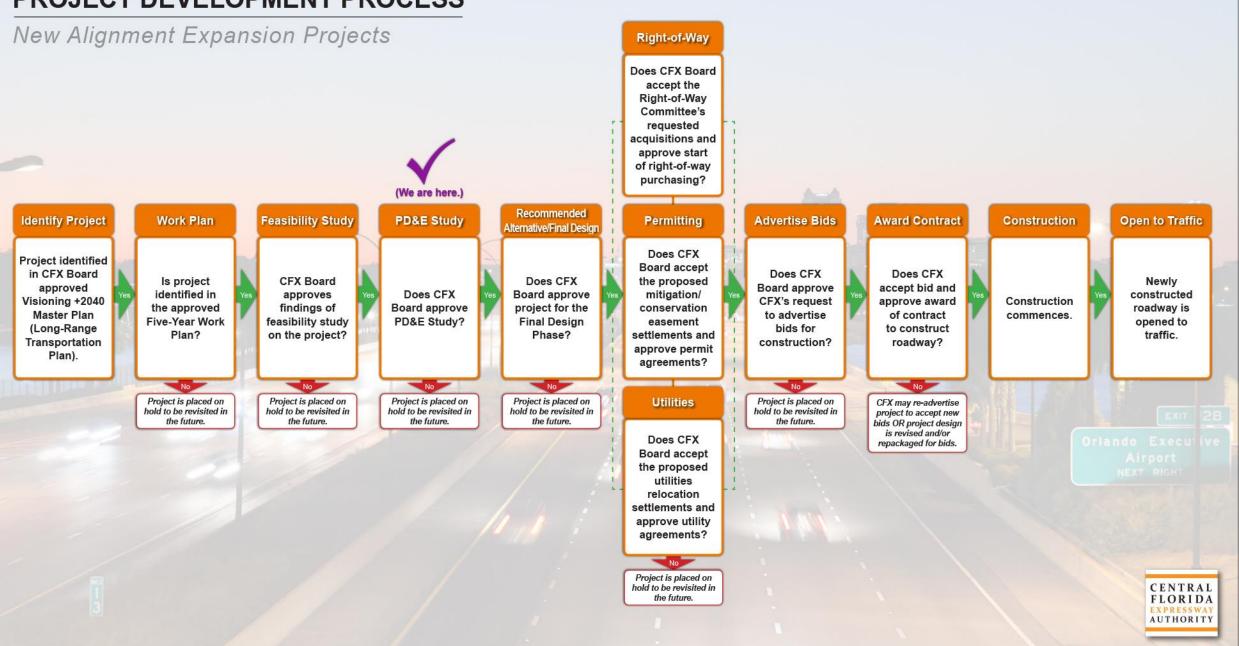
Feasibility Study Public Involvement: Public Meetings



6 Meetings 1,300 Participants 630 Comments



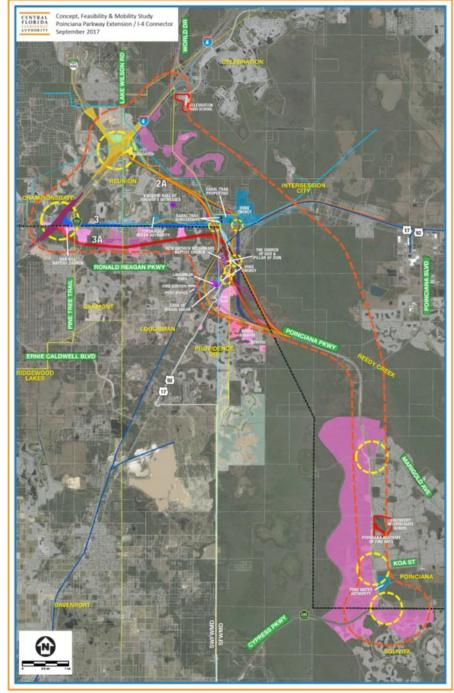
PROJECT DEVELOPMENT PROCESS



Poinciana Parkway Extension Feasibility Study

- Widen Poinciana Parkway
- Evaluated Alternatives: Parkway to I-4

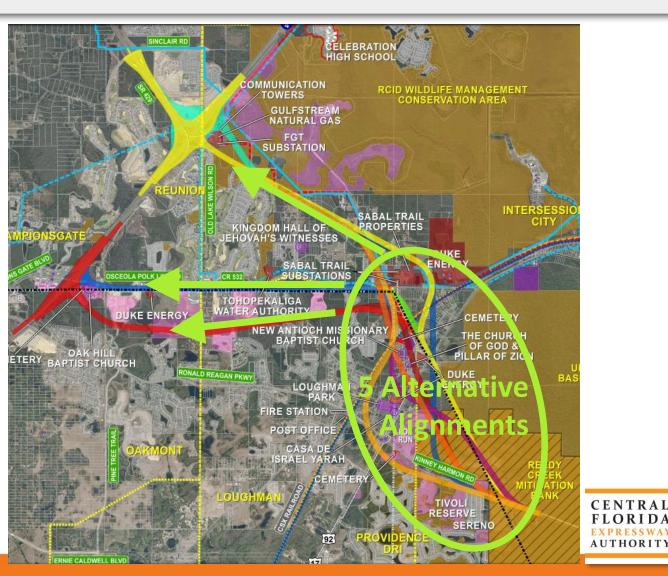






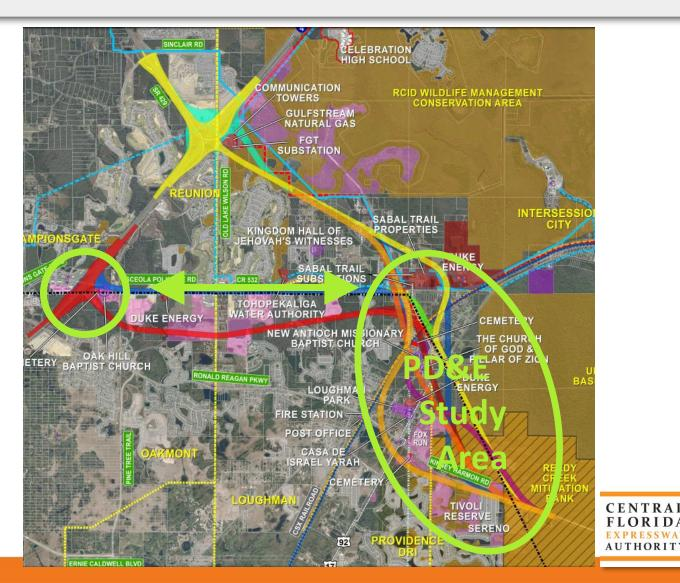
Poinciana Parkway Extension Feasibility Study and Findings

- 5 alternative alignments: Parkway to CR 532
- 3 alternative alignments: CR 532 to I-4
- Project may be viable (CFX criteria)
- Phase I: Connection to CR 532



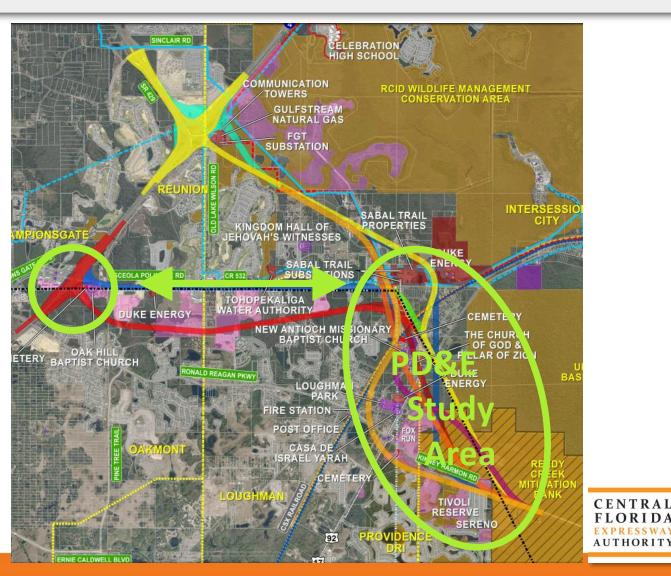
Benefits of Phased Approach North end of bridge to CR 532

- I-4 connection: Requires FDOT and FHWA approval
 - Consistent with I-4 plans
 - Years to determine
- Project advancement: Extension to CR 532
- Improvements by others:
 - Osceola County: Widen CR 532
 - FDOT/Osceola County: I-4/CR 532 interchange



Poinciana Parkway Extension PD&E Study

- Focus: Parkway bridge to CR 532
- Alternative alignments: Compatible with future I-4 connection (SR 429 or CR 532)
- Consider improvements by others
 - Widen CR 532
 - I-4/CR 532 interchange



Poinciana Parkway Extension Purpose and Need

- Enhance mobility: CR 532 to Parkway
- Reduce roadway congestion and delays
- Expand regional connectivity
- Provide transportation infrastructure for planned growth
- Provide consistency with local plans and policies
- Enhance safety

EAG and PAG input: Contribute to developing Purpose and Need

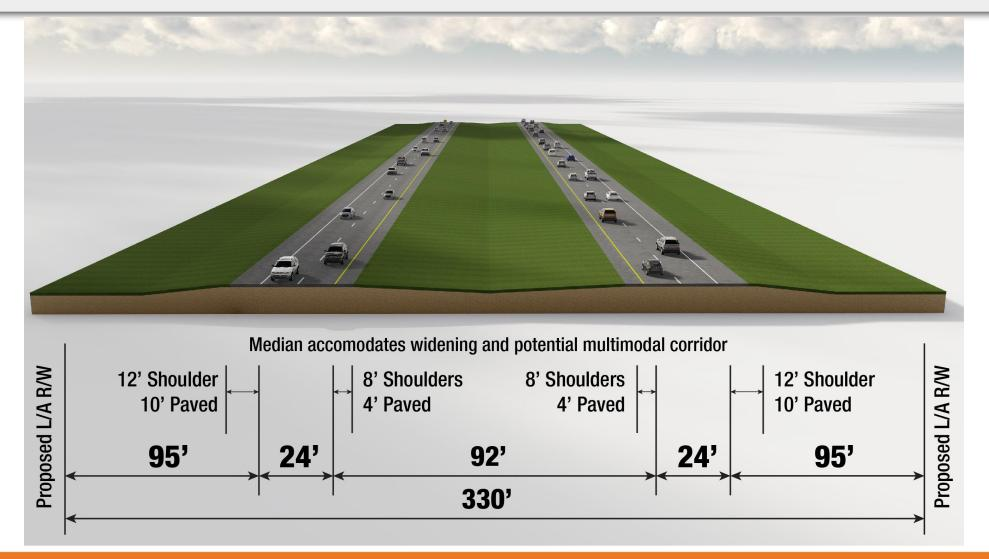


Study Methodology

- Follow FDOT PD&E Manual
- Project Environmental Impact Report (PEIR) (CFX approval)
- Analyze and document potential impacts
 - Physical
 - Natural
 - Social
 - Cultural



Poinciana Parkway Extension Typical Section on New Alignment



CENTRAL FLORIDA EXPRESSWAY AUTHORITY

Poinciana Parkway Extension Constraints

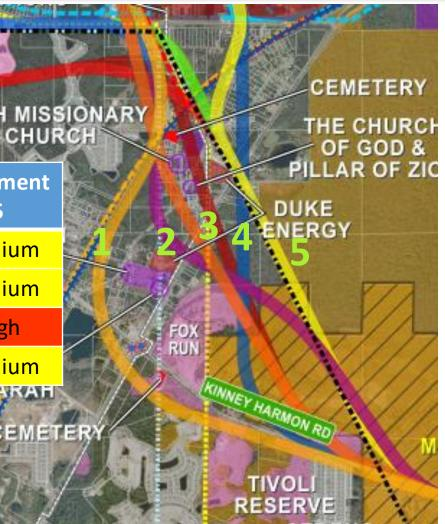
- Mitigation Bank
- Wetlands
- Cemeteries
- Places of Worship
- Loughman Park
- Loughman Community
- Power Substations
- Gas Transmission
 Substations
- Businesses and Residences



Poinciana Parkway Extension Anticipated Impacts

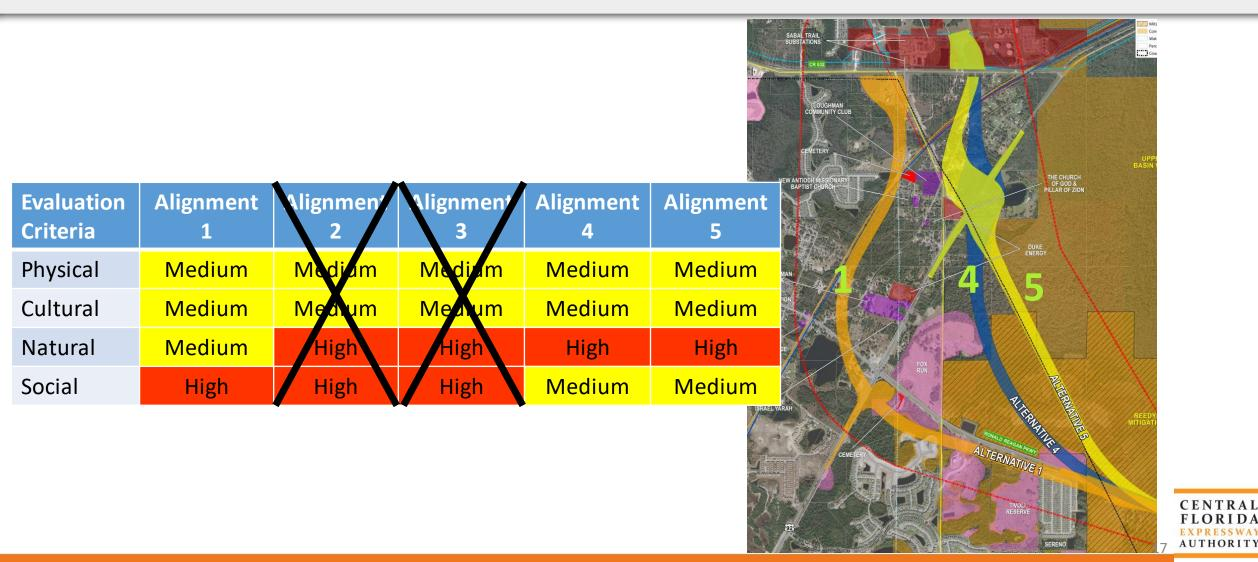
From north end of bridge to CR 532

Evaluation Criteria	Alignment 1	Alignment 2	Alignment 3	Alignment 4	Alignment 5
Physical	Medium	Medium	Medium	Medium	Medium
Cultural	Medium	Medium	Medium	Medium	Medium
Natural	Medium	High	High	High	High
Social	High	High	High	Medium	Medium



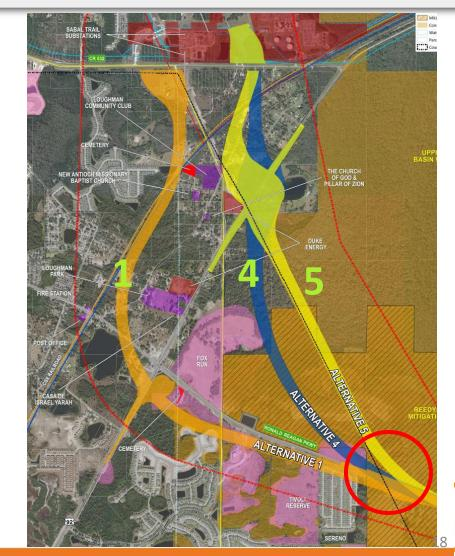
CENTRAL FLORIDA EXPRESSWAY AUTHORITY

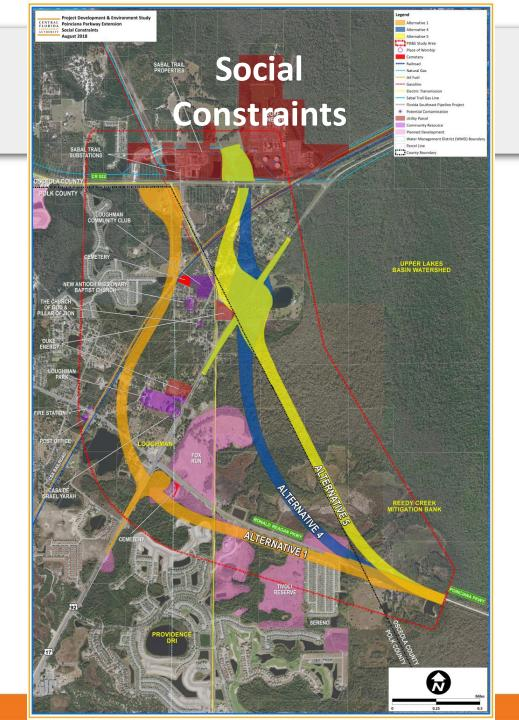
Poinciana Parkway Extension Eliminate Alignments 2 and 3 from PD&E

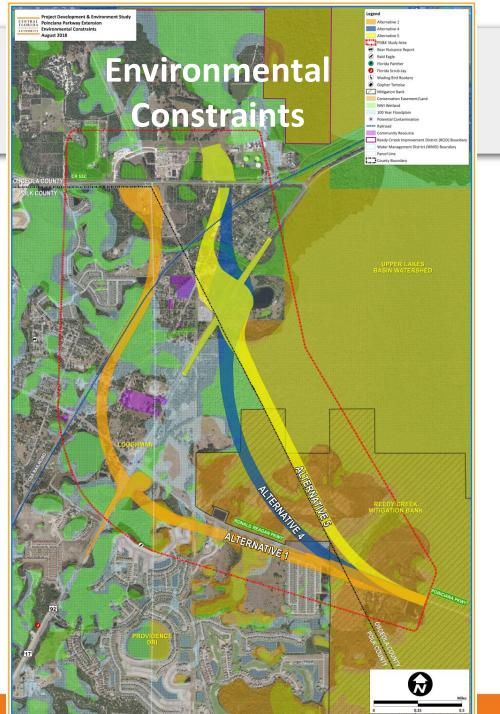


Poinciana Parkway Extension Polk County, Osceola County & OCX Agreement

- Expansion: Maintain connection to Ronald Reagan Parkway
- Alternative 1: East-west connection to Poinciana Parkway
- Alternatives 4 and 5: Adding east-west connection (evaluation)
- Polk County access to I-4 Connector (US 17/92 interchange)
- CFX: Work with Polk County to evaluate connections









CENTRAL FLORIDA	Poinciana Parkway Extension PD&E Study Schedule															
EXPRESSWAY AUTHORITY		2018				2019										
	JUL	AUG	SEP	ост	NOV	DEC	JAN	FEB	MAR	APR	MAY	JUN	JUL	AUG	SEP	ОСТ
Notice to Proceed	*															
Existing Conditions Analysis	-															
PAG and EAG Meetings 1		*														
Ongoing Stakeholder Meetings		_					_									
Kickoff Public Meeting			*													
Environmental Data Collection																
Engineering Data Collection																
Alternatives Analysis										•						
Perform Environmental Analysis																
Perform Engineering Analysis																
Draft Environmental & Engineering Reports						_				_						
PAG and EAG Meetings 2								*								
Alternatives Public Workshop									*							
Select Preferred Alternative									-							
Draft Preliminary Engineering Report and Project Environmental Impact Report																
PAG and EAG Meetings 3													7			
Public Hearing														7	r	
Final Preliminary Engineering Report and Project Environmental Impact Report																
CFX Review and Approve Final Preliminary Engineering Report and Project Environmental Impact Report															7	



Public Involvement

- Multiple opportunities for participation
- Environmental & Project Advisory Groups
- Public Meetings
 - Kick-off September 25, 2018
 - Alternatives Workshop March 2019
 - Public Hearing August/September 2019



- Board Presentations CFX, Osceola and Polk Board of County Commissioners
- Stakeholder Meetings
- CFX Study Webpage & Study Facebook Page



Poinciana Parkway Extension PD&E Study

Comments And Questions

For more information contact: Mary Brooks Public Involvement Coordinator 407-802-3210 <u>Projectstudies@CFXway.com</u>

