

### LAKE / ORANGE COUNTY CONNECTOR (US 27 TO SR 429) PROJECT ADVISORY GROUP (PAG) MEETING #1 SUMMARY

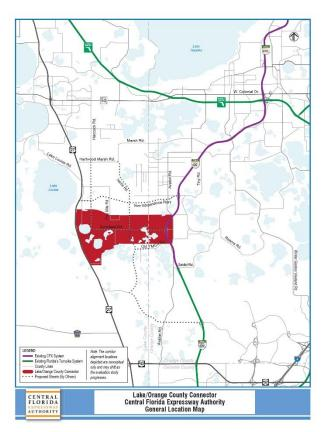
**Date/Time:** Monday, July 30, 2018; 9:30 a.m. – 11:00 a.m.

**Location:** Central Florida Expressway Authority (CFX), 4974 ORL Tower Road, Orlando, FL 32807,

Boardroom

**Attendees:** Thirty-four PAG members and ten staff members attended. Two PAG members

participated via GoToMeeting. See sign-in sheets attached.



#### I. Notifications

Invitation letters were emailed to 61 members of the PAG on July 9, 2018.

#### II. Welcome

Kathy Putnam, CFX's Public Involvement
Coordinator, called the meeting to order at 9:34
a.m. and welcomed everyone. She gave a brief
introduction about the meeting and provided
safety, housekeeping and Title VI information. She
also mentioned that the meeting was being
recorded and there were members participating via
GoToMeeting. Attendees introduced themselves
and the organizations they represented.

#### III. Presentation

Will Sloup, Consultant Project Manager with Metric Engineering, presented the following information, including:

#### Study Objective

The Lake / Orange County Connector PD&E study will determine if a limited access facility between US 27 in south Lake County and SR 429 in west Orange County is viable and fundable in accordance with CFX policies and procedures. New interchanges are proposed at US 27 and the future extension of CR 455 in Lake County. The existing Schofield Road interchange with SR 429 in Orange County will remain but be modified to accommodate free-flow traffic movements between SR 429 and the proposed Lake / Orange County Connector.



#### Study Area

At the present time, the study area is generally undeveloped. The study area lies within Lake County and Orange County and the limits are generally described as: Porter Road on the north; SR 429 on the east; Old YMCA Road on the south; and US 27 on the west. (Presented on the slide was a map of the study area which was also available in the room as a 40" x 64" display board.)

#### Future Land Use

The study area falls within the Wellness Way Area Plan and the Horizon West Special Planning Area.

The Wellness Way Area Plan has been recognized for many years as an area that has significant potential for economic development in southeast Lake County. It's comprised of approximately 15,471 acres in southeast Lake County. The anticipated build out of 16,531 units will generate over 26,839 jobs.

Horizon West is a fast-growing, master-planned community in southwest Orange County. This is highlighted by the fact that Horizon West's share of all approved single-family building permits within Orange County has steadily increased since 2002 and comprised more than 50% of issued

permits in 2015. The study area falls within the Town Center and Village H (Hickory Nut) of Horizon West. The Town Center will be a regional employment center with a projected employment force of over 27,000.

#### Project Needs

The need for a transportation project arises from deficiencies, issues or concerns that currently exist or are expected to occur within the study area. In short, the need establishes the rationale for pursuing a project. There are six project needs that serve as justification for the proposed Lake / Orange County Connector:

- 1. Improve connections between area roads.
- 2. Accommodate future transportation demand.
- 3. Provide consistency with local and regional plans.
- 4. Support economic viability and job creation.
- 5. Support intermodal opportunities.
- 6. Enhance evacuation and emergency services.

#### • CFX Project Development Process

CFX follows a project development and environment, or PD&E, process for new alignment expansion projects. At the conclusion of the PD&E study one of two things can occur - the proposed project can either move forward into the final design phase or be placed on hold to be revisited in the future.

#### Current Phase – PD&E Study

Simply stated, the PD&E Study will determine if there is an engineering and environmentally feasible alternative to meet the project needs. Using the results of previous studies as a foundation, a feasible corridor for the proposed toll road will be identified. Several alignments within the corridor will then be developed and evaluated to identify a preferred alternative. The PD&E study and Final Design phases are funded in CFX's Five-Year Work Plan. Design funds are indicated as placeholder in fiscal years 2021/22 and 2022/23 until the CFX Governing Board approves the results of this PD&E Study.

#### • Project History – Identify Project

The Lake / Orange County Connector is identified in the 2040 Master Plan and was also identified in previous Master Plans (2025, 2030 and 2035) as the "Wellness Way Corridor". It is also identified in Lake County and Orange County Long Range Transportation Plans.

#### Project History – Feasibility Study

In 2002 CFX studied the feasibility of a limited access toll road to connect US 27 on the west with Florida's Turnpike and the then newly constructed SR 429. Based on the concepts that were developed, the study concluded that only the Southern Corridor offered any long-term opportunity for CFX participation. The Southern Corridor was in the general area of Schofield Road.

Again in 2007, CFX studied the feasibility and viability of a potential US 27 to SR 429 expressway connection within an area south of Hartwood Marsh Road and north of US 192. The study identified Corridors A, C and D as the three overall viable corridors. In the end Corridor C, which paralleled Schofield Road, was not recommended due to potential impacts to the planned Horizon West Town Center at the eastern terminus.

In 2017, CFX completed a preliminary traffic and revenue analysis of three alignments. The "Southern Alignment", located in the general area of Schofield Road, was found to provide the greatest potential for revenue generation and a recommendation was made to move forward with a Feasibility/PD&E Study.

#### Schedule

The study began in May 2018 with a 15-month schedule. In August we will be finalizing corridor analysis, the analysis that will help identify the most feasible corridors. We will then proceed to alternatives analysis which will help identify a preferred alternative. Three PAG/EAG meetings will be held throughout the course of the study. Today we are discussing corridors, the next time we meet will discuss several alternative alignments, and the final time we meet we will focus on the preferred alternative.

#### • Corridor Analysis – Social Constraints Map

We have separated the study area into three segments and have developed several 800' wide corridors. This resulted in a total of 16 corridor segments that we are able to evaluate in different combinations to create a direct link between US 27 and SR 429. These corridors were then mapped against known constraints. (Presented on the slide was the Social Constraints Map which was also available in the room as a 40" x 64" display board.)

#### • Corridor Analysis – Environmental Constraints Map

(Presented on the slide was the Environmental Constraints Map which was also available in the room as a 40" x 64" display board.)



#### • Corridor Analysis - Evaluation Criteria

The corridors will be evaluated to determine how well the six project needs are satisfied. The corridors will also be evaluated based on engineering, environmental and socio-economic criteria that were tailored to fit the characteristics of the study area. Evaluation matrices will be developed, based on these criteria, to facilitate the comparison of corridors.

#### • Corridor Analysis - Public Involvement

Public involvement is critical throughout the study process. Multiple opportunities to provide input are being provided. Comments received during corridor analysis will be used to refine the project needs, corridor constraints and evaluation criteria. The results of the corridor analysis will be summarized in an Alternatives Corridor Evaluation Report which will be made available for public review.

#### Next Steps

We will continue to solicit public input on the corridor alternatives with a Public Informational Meeting scheduled to occur on August 30<sup>th</sup> from 5:30 pm to 7:30 pm at the Clermont Arts & Recreation Center in Clermont. The meeting will be held in an open house format. After this meeting the corridor analysis will be finalized, and the study team will begin alternatives analysis. Following today's meeting the PowerPoint presentation, meeting summary and meeting materials will be posted to the study website and Facebook page. The presentation will also be emailed to the PAG & EAG members.

#### IV. Questions & Discussion

Kathy Putnam invited questions and discussion on the presentation and/or project study.

- **Herb Kahlert, Karl Corporation:** We own 800 acres at the east end of the corridor. Any of the alignments will bisect our property and we are concerned with it being limited access. We previously asked for consideration of non-limited access, local road system. We would like to remain closely informed on the progress of the study.
- Jim Karr, South Lake Crossing: We feel that Hancock Road should have access and CR 455.
   Only one access point is troubling as a land owner. We feel that there should be more access points along the corridor and there are also some environmental concerns. What is left would severely damage our property. Hancock Road should have access, as it is part of the local roadway network.
- Ed Williams, City of Winter Garden: We see a need for everyone that is using SR 535 to SR 429. We like the northern most connection as it will pull more people. Definitely see a need for the road.
- **Renzo Nastasi, Orange County:** Several study corridors go through our Town Center. The potential impacts to property owners currently in various phases of development could be significant. Perhaps there could be a limited access roadway and also a local network.



- Shannon Schmidt, City of Clermont: We do have pending development at the north end. I
  would encourage CFX to coordinate with land owners/developers and am not in favor of a
  limited access corridor.
- **Kathy Putnam** asked if anyone in attendance could speak to plans for Wellness Way, or connections to Horizon West, or any other plans in the works.
- **Jim Karr:** There is ongoing work on Wellness Way providing access for both Lake and Orange counties. When asked if there was an established time line he replied that they were working on it.

- **Kathy Putnam** then inquired whether anyone from the Chambers of Commerce want to speak to economic viability.
- **Jim Karr** asked what the study team saw as the purpose of this road. **Will Sloup** replied that it was defined as a system expansion and that local governments supported this system expansion. Due to activity with local roadways there was a need to create a system within the local network to provide regional benefit.
- Renzo Nastasi: Orange county is in support of an east-west connector whether it is this or another one. Mr. Karr is looking at a potential east/west connection near Independence Way. Further South is Western Way, providing another connection. That's three different corridors, all of which may come to fruition. Mr. Nastasi sees the benefits of a limited access facility but realizes impacts to property owners need to be considered. He would also like to see impacts to Town Center minimized.
- Stina D'Uva, West Orange Chamber of Commerce: A toll road was not feasible previously. An organization known as the Southwestern Task Force and the Chamber supported what is now Wellness Way (the most northern corridor) at the time, as traffic relief for SR 50. The Chamber will get together after this meeting to discuss options and what we feel is the best corridor with fewest impacts to the Town Center.
- **Herb Kahlert:** Many of the property owners in the area have owned their land for more than 20 years and rode out the economic downturn in 2007. Lake County has recently adopted a regional plan that was referenced here, about 15,000 acres, which has been formally adopted. We were in a holding status for many years in terms of additional land uses. As we begin to now plan, development requires 1,000 acres or more. They will spend the next five to 10 years trying to get developments in place. Hopefully Lake County and CFX will realize what impacts will mean to those large tracts: bisecting them so that they would no longer meet the 1,000-acre requirement. **Will Sloup** added that the study is six months from being able to narrow down the location and width of the corridor. **Mr. Kahlert** expressed concern over government controlling the development planning.
- Mike Litvany, Hickory Grove LLC: Is the idea of a limited access roadway carved in stone? Will
  Sloup responded that the study is described as a (limited access) system expansion, but that the
  ultimate recommendation will be made at the conclusion of the study. Litvany added that there
  are other ways to fund roadways. You would bisect our properties leaving the balance of the
  property virtually unusable.
- David Hill, Southern Hill Farms: We have a 120-acre farm (the Southern boundary is Schofield Road). We are developing agritourism right where the northern corridor is. We are currently the only viable business in the area, and this roadway will be devastating to us. We vehemently oppose the northern corridors.
- **Shannon Schmidt, City of Clermont**: The northern alignment will be disruptive to development currently in the works.

There were no more comments, so Kathy Putnam thanked everyone for attending and providing input. She mentioned that the next PAG will be in early 2019 and reiterated all methods available for providing comments and questions. The meeting concluded at 10:17 a.m.

#### **END OF SUMMARY**

This meeting summary was prepared by Kelly Hiden, Public Involvement Coordinator with The Valerin Group, Inc. It is not verbatim but is a summary of the meeting activities and overall discussion. If you feel something should be added or revised, please contact Kelly Hiden by email at kelly@valeringroup.com or by telephone 407-508-0839 within five days of receipt of this summary.

#### PAG attendees:

Loren Bender – Valencia College

Julie Bendure - Floribra-Bradshaw

Chris Carmody – Apartment Association of Greater Orlando

Roger Chapin – Mears Transportation

Rex Clonts – Clonts Groves, Inc.

Diane Dethlefs - Orange County (Commissioner's aide - District 1)

Chris Dougherty – S&ME (Consultant)

Jonathan Droor – Lennar Land Development

Stina D'Uva – West Orange Chamber of Commerce

Mark Griffith - Cra-Mar Groves

Hugh Harling – East Central Florida Regional Planning Council

Jose Hernandez - Orange County Utilities

Lisa Hill – Southern Hill Farms

David Hill - Southern Hill Farm

Rafael Jimenez - CEMEX

Herb Kahlert – Karl Corp.

Jim Karr - South Lake Crossing

Nick Lepp - MetroPlan Orlando

Mike Litvany - Hickory Grove LLC

Richard Levey - Levey Consulting

Mark Massaro – Orange County Public Works

Brandon Matulka - Lake County (Agency for Economic Prosperity)

Tim McClendon – Lake County Planning & Zoning

Renzo Nastasi - Orange County (Community, Environmental and Development Services)

Jimmy Roper – Land owner

Scott Ruland - Water Conserv II

Jenelle Schmidli – Greater Orlando Builders Association

Shannon Schmidt – City of Clermont

Lee Steinhauer - Greater Orlando Builders Association

Marcie Tinsley – Karl Corp.

Keith Trace – Mattamy Homes

Thomas Werner – City of Clermont

Ed Williams - City of Winter Garden

Cuqui Whitehead - City of Clermont

#### GoToMeeting Attendees:

Kevin Plenzler - CDMSmith


Doug Byrd – Wantman Group

#### Staff

Joseph Berenis – CFX

Brian Hutchings – CFX

Jonathan Williamson – Dewberry
Merissa Evans – Dewberry
Will Sloup – Metric Engineering
Jazlyn Heywood – Metric Engineering
Carleen Flynn – CDMSmith
Kathy Putnam – Quest Corporation of America
Sheri Croteau – Quest Corporation of America
Kelly Hiden – The Valerin Group




Lake / Orange County Connector Feasibility / Project Development & Environment (PD&E) Study

PROJECT ADVISORY GROUP - MEETING NO. 1

CFX Project No.: 599-225

CFX Headquarters, 4974 ORL Tower Rd, Orlando, FL 32807

			City/State/Zip	Email Address	Initials
ame	Organization	Audico	22001	hbarley@metroplanorlando.org	
	MetroPlan Orlando	250 S. Orange Avenue,	Oriando, 12 32002	david.bass@cityoforlando.net	
arola barrey	City of Orlando – Public Works	400 S. Orange Avenue	Oriando, 12 32002	lbender2@valenciacollege.edu	LB
	Valencia College	P. O. Box 3028	Oriando, 12 32002	bendure@floribra.com	33
oren bender		PO Box 617138	Orlando, FL 32861	. Osmail.com	1.0
The Deliane	Floribra-Bradshaw LLC	City of Winter Garden	Winter Garden, FL 34787	SCOTTDOyu.orange@gritam	
cott Boyd	West Orange South Lane	Chamber	Celandou, FL Hallis	- Oalermontfl org	
	Development Task Force	300 W. Plant Street 685 W. Montrose Street	Clermont, FL 34711	sbrunson@clermontfl.org	
1/1112/11111111111111111111111111111111	City of Clermont	1 Church	Bartow, FL 33830	jcodosalisbury@cfrpc.org	
ennifer Codo-	Central Florida Regional Florida		Clermont, FL 34711	davidc@southlakechamber-fl.com	
alisbury	South Lake Chamber of	620 W. Montrose Street	Clermont, FL 34711		
David Colby	Commerce	301 E. Pine St., Ste. 900	Orlando, FL 32801	john.davis@orlando.org	an A
John Davis	Orlando Economic i di circo	201 South Rosalind Ave.	Orlando, FL 32801	district1@ocfl.net	DMB
Diana Dethlefs	Orange County Government		Orlando, FL 32861	cdougherty@smeinc.com	
	Floribra-Bradshaw LLC	PO Box 617138	West Park Basch, Fa.		11)
Chris Dougnerty			33499	jon.droor@lennar.com	70
Innathan Droot	Lennar – Land Development	12184 W. Colonial Drive	Winter Garden, FL	sduva@wochamber.com	28
	West Orange Chamber of	12184 W. Coloma, 277	34787	tdykehouse@clermontfl.org	
	Commerce	685 W. Montrose Street	Clermont, FL 34711		
D. JANNING	City of Clermont	201 W Burleigh Boulevard	Tavares, FL 32778	fixh@lake.k12.fl.us	
Harry Fix	Lake County Public Schools	201 11 50			



Lake / Orange County Connector Feasibility / Project Development & Environment (PD&E) Study PROJECT ADVISORY GROUP - MEETING NO. 1

CFX Project No.: 599-225

CFX Headquarters, 4974 ORL Tower Rd, Orlando, FL 32807

		July 30, 2018 9:30	0 a.m. – 11:30 a.m.		Initials
Name	Organization	Address	City/State/Lip	Email Address	
		350 N Sinclair Avenue	13//3/05 51 36//0	ggadiel@lakecountyfl.gov	
George Gadiel	Lake County Engineering	550 N Silician 7 Contra	Winter Garden, FL	tgerhartz@wintergarden-fl.gov	
Tanja Gerhartz	City of Winter Garden	300 W. Flatte Street		Olakacountyfl gov	
Tarija Gerriarez			lavales, it serve	sgreene@lakecountyfl.gov	- 0
Steve Greene	Lake County Planning & Zonning	313 W Wall Street,	Winter Garden, FL 34778	mgriffith@griffithfs.com	Zu
Mark Griffith	Cra-Mar Groves	PU BUX 783000		hharling@ecfrpc.org	1 ##
	Fact Control Florida Regional	455 N. Garland Avenue,	Orlando, FL 32801		1 Hot
Hugh Harling		Fourth Floor	Orlando, FL 32825	Jose.Hernandez2@ocfl.net	arm 1
Jose Hernandez	Orange County Utilities	9150 Curry Ford Road	Apopka, FL 32703	HLongFarms@aol.com	174
	WD Long Family Farms LLC	522 S. Hunt Club Blvd. #310			4
Lisa Hill	(Southern Hill Farms)	522 S. Hunt Club Blvd. #310	Apopka, FL 32703	davide Southernhill farms. C	and DIF
David Hill	WD Long Family Farms LLC	522 S. Huitt Club Divar		ghuttmann@metroplanorlando.org	
David IIII	(Southern Hill Farms)	250 S. Orange Ave., Suite 200	Orlando, FL 32801		
Gary Huttmann	MetroPian Oriando	9150 Curry Ford Road	Orlando, FL 32825	MarkC.Ikeler@ocfl.net	
	Orange Coulty Othices		Orlando, FL 32807	barbara.jenkins@ocps.net	
Mark Ikeler	Orange County Public Schools	6721 Hanging Moss Road		rafael.jimenez@cemex.com	Ro
Barbara Jenkins		1501 Belvedere Road	West Palm Beach, FL 33406	RAFAele. Jinenezo CEMEX.	on
Rafael Jimenez	CEMEX	The state of the s	1 51 22751		
	Greater Orlando Builders	1953 Clayton Heritage Way	IVICITE IN THE		11.4.
Steve Johnson	Association	500 Australian Ave. S #710	West Palm Beach, FL	herb@karlcorp.com	HER
	Davidson Harvest LLC (Karl Corp.)	500 Australian Ave. 5	33401	hans@karlcorp.com	
Herb Kahlert		1: Ava S #710	West Palm Beach, FL	nans@karicorp.com	
1/ blort	Davidson Harvest LLC (Karl Corp.)	300 Australia	33401		
Hans Kahlert	D. Contraction				



CFX Lake / Orange County Connector Feasibility / Project Development & Environment (PD&E) Study PROJECT ADVISORY GROUP - MEETING NO. 1

CFX Project No.: 599-225

CFX Headquarters, 4974 ORL Tower Rd, Orlando, FL 32807

Name	Organization	Address	City/State/Zip	Email Address	Initials	
Jim Karr				landminus@aol.com		
Mark Massaro	Orange County Public Works	4200 S John Young Parkway	Orlando, FL 32839	mark.massaro@ocfl.net	all	
Tim McClendon	Lake County Planning & Zoning	315 W Main Street, 5th Floor	Tavares, FL 32778	tmcclendon@lakecountyfl.gov	m	
Fred Milch	East Central Florida Regional Planning Council	455 N. Garland Avenue, Fourth Floor	Orlando, FL 32801	fmilch@ecfrpc.org		
Cedric Moffett	Orange County Parks & Rec	4801 W. Colonial Dr.	Orlando, FL 32808	cedric.moffett@ocfl.net		
Stephanie Murray	Walt Disney World Imagineering (WDI)	1365 Avenue of the Stars	Orlando, FL 32836	stephanie.n.murray@disney.com		
Renzo Nastasi	Orange County Community, Environmental and Development Services	4200 S John Young Parkway	Orlando, FL 32839	renzo.nastasi@ocfl.net	RN)	
Steve Pash	City of Winter Garden	300 W. Plant Street	Winter Garden, FL 34787	spash@cwgdn.com		
Rusty Payton	Florida Association of Homebuilders	2600 Centennial Place	Tallahassee, FL 23208	rpayton@fhba.com		
James Penny	Greater Orlando Builders Association	1953 Clayton Heritage Way	Maitland, FL 32751			
Douglas Pickell	Water Conserv II Operators w/ WSP	17498 McKinney Road	Winter Garden, FL 34787	douglas.pickell@wsp.com		
Regina Ramos	Orange County Parks & Recreation	4801 W. Colonial Drive	Orlando, FL 32808	regina.ramos@ocfl.net		
odd Rimmer	Walt Disney World Imagineering (WDI)	1365 Avenue of the Stars	Orlando, FL 32836	todd.rimmer@disney.com		
cott Ruland	Water Conserv II Operators w/ Woodard & Curran	17498 McKinney Road	Winter Garden, FL 34787	scott.ruland@waterconservii.com	R	



CFX Lake / Orange County Connector Feasibility / Project Development & Environment (PD&E) Study PROJECT ADVISORY GROUP - MEETING NO. 1

CFX Project No.: 599-225

CFX Headquarters, 4974 ORL Tower Rd, Orlando, FL 32807

Name	Organization	Address	City/State/Zip	Email Address	Initials
	J. Jan.		FI 24711	sschmidt@clermontfl.org	175
hannan Calansialt	City of Clermont	685 W. Montrose Street	Clermont, FL 34711	fschneider@lakecountyfl.gov	
hannon Schmidt		350 N Sinclair Avenue	Tavares, FL 32778		
red Schneider	Lake County Engineering		Orlando, FL 32819	dseliga@boyddev.com	
Dennis Seliga	Boyd Development Corp.	7586 W Sand Lake Road		mike.shannon@dot.state.fl.us	
	FDOT - District Five	719 S. Woodland Blvd	DeLand, FL 32720	psteed@cfrpc.org	
Mike Shannon		555 E. Church Street	Bartow, FL 33830	psteed@cripc.org	
Patricia Steed	Central Florida Regional Planning Council		Maitland, FL 32751	lee@greaterorlandoBA.com	10
	Greater Orlando Builders	1953 Clayton Heritage Way	Maitianu, TE 32731		->-
Lee Steinhauer	Association			david.strong@orlandohealth.com	
David Strong	Orlando Health Hospital			chip@aago.org	
	Apartment Assoc. of Greater				
Chip Tatum	Orlando	500 Australian Ave. S #710	West Palm Beach, FL	Marcie @cles wph	www.
A-raia Tincley	Davidson Harvest LLC (Karl	500 Australian Ave. 5 11725	33401	alissa.torres@ocfl.net	
Marcie Tinsley	Corp.)	P. O. Box 1393	Orlando, FL 32802		
Alissa Torres	Orange County Planning		Orlando, FL 32802	eric.ushkowitz@ocfl.net	
	Orange County Planning	P. O. Box 1393	Clermont, FL 34711	lvandever@clermont.org	
Eric Ushkowitz	City of Clermont	685 W. Montrose Street		william.wen@ocps.net	
Lee VanDever		6721 Hanging Moss Road	Orlando, FL 32807	William. Wene oopss	1
	Orange County Public		Clermont, FL 34711	twerner@clermontfl.org	We
Bill Wen	Schools City of Clermont	685 W. Montrose Street		wwhite@lakecountyfl.org	-
Thomas Werner		350 N Sinclair Avenue	Tavares, FL 32778	wwnite@lakecountym.org	
William White	Lake County Engineering	330 N Silician 7.			

CENTRAL FLORIDA EXPRESSWAY AUTHORITY

### SIGN IN

CFX Lake / Orange County Connector Feasibility / Project Development & Environment (PD&E) Study
PROJECT ADVISORY GROUP - MEETING NO. 1

CFX Project No.: 599-225

CFX Headquarters, 4974 ORL Tower Rd, Orlando, FL 32807 July 30, 2018 9:30 a.m. – 11:30 a.m.

Name	Organization	Address	City/State/Zip	Email Address	Initials
Cuqui Whitehead	City of Clermont	685 W. Montrose Street	Clermont, FL 34711	cwhitehead@clermontfl.org	NE DANGER
Virginia Whittington	MetroPlan Orlando	250 S. Orange Avenue, Ste 200	Orlando, FL 32801	vlwhittington@metroplanorlando.org	
Michael Woods	Lake-Sumter MPO	225 W. Guava Street, Suite 211	Lady Lake, FL 32159	mwoods@lakesumtermpo.com	
Jim Yawn	Walt Disney World Imagineering (WDI)	1365 Avenue of the Stars	Orlando, FL 32836	jim.yawn@disney.com	
Jeitelle Schmidli	JOBA	1953 clayton Heritage Way	Maitland, Fz 32751	Jenelle@greater or landoba.com	4
Sel Willeans	City of Wher Colo	300 W Nort St	Wutter Calenti	ewillians & cugdry, com	
Hick Ly			solde El	NIETP @ muhophosho . OTC	R
Richard Leve	Leury consultie			never @ levery consulting , cons	RU
Branda Matill	ccscd y	20763 UCZ7 Groveland	Graveland FL	bonatelka Dake countyfligor	Bu
Roger Chapin				RChapin @ Mears com	
Jim Kar	South Lk. Chossing	POBOX 135	Wirchermer, 71.	Landminus W AOL. com	92
KEITH TRACK	mptpm	1900 Shumit BNORBLU	p oriano, Pl	KEITH . TRAGE EMATTAMY GRP.COM	the state of the s
Finny Rojer		6083 MAIN ADE 25	MinneolASI		12
mis Douglery	SAME	1615 Edgewater Dr	Orlando, Fr 3280	6 colongherty@smeinc.com	000

In Had S chris carmudy@gray-robnsin com m hacking@ecfrpe.org wrolonts @ xahor com Email Address P.O. B& 622169 Ovisdo 32765 Address Velencia (21/2/ Apwhrant Associates of Grente Omindo Organization Clorts Grosses, Inc Carmody -Bender -onts Miss C onen

The second of th

The Manney of the Manney of the A

The trivial design in the second

Manage of the state of the stat

March Charles March Const

Contract of the Contract of th

Andrew Carres

The state of the s

Contraction of the second of t

Colonal Annual Annual Control of the Control of the