

AUTHORITY

PROJECT ADVISORY GROUP MEETING NO. 1 **JULY 30, 2018**

Title VI Compliance

This meeting, project, or study is being conducted without regard to race, color, national origin, age, sex, religion, disability or family status. Persons wishing to express their concerns relative to compliance by the Central Florida Expressway Authority (CFX) with Title VI may do so by contacting:

Kathy Putnam
Public Involvement Coordinator
4974 ORL Tower Road
Orlando, FL 32807
407-802-3210

<u>LakeOrangeStudy@CFXway.com</u>

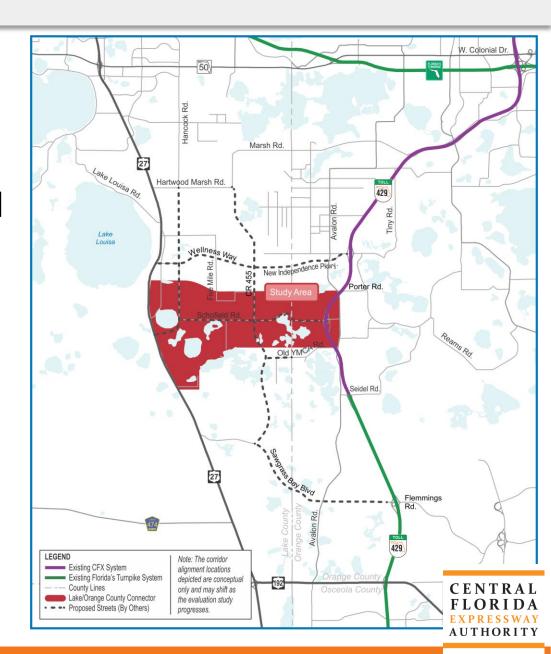
All inquiries or complaints will be handled according to CFX procedure and in a prompt and courteous manner.



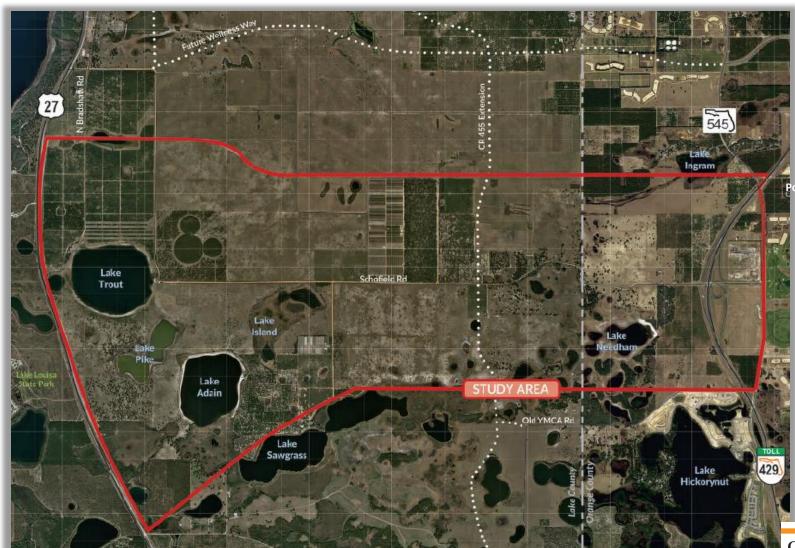
Study Objective

 Determine if a Lake/Orange County Connector is viable and fundable.

New interchanges
 proposed at US 27 and
 CR 455's future
 extension.

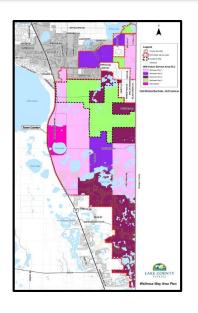


Study Area



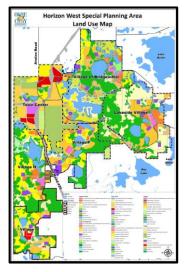
CENTRAL FLORIDA EXPRESSWAY AUTHORITY

Future Land Use



Wellness Way Area Plan

- Significant economic development potential
- Five future land use categories Wellness
 Way 1, 2, 3, 4 and the Town Center



Horizon West Special Planning Area

- Fast-growing master-planned community
- Anticipated build-out of 40,000 dwelling units

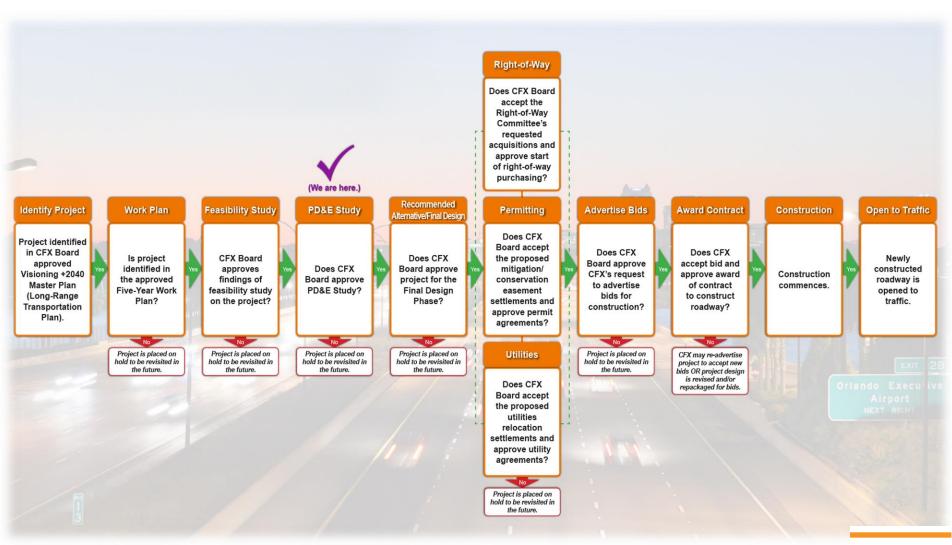


Project Needs

- Improved connections between area roads
- Puture transportation demand
- Consistency with local & regional plans
- 4 Economic viability & job creation
- Intermodal opportunities
- 6 Evacuation & emergency services



CFX Project Development Process



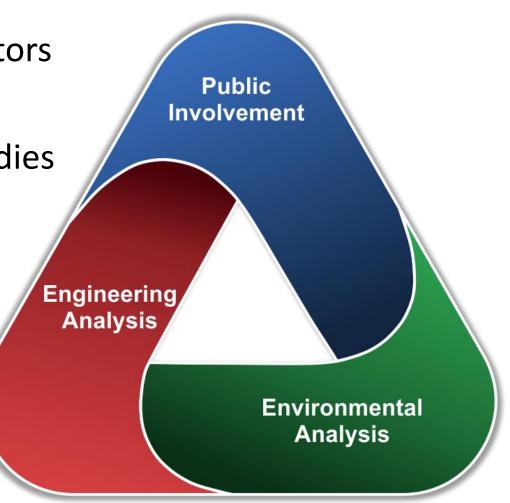
CENTRAL FLORIDA EXPRESSWAY AUTHORITY

Current Phase - PD&E Study

 Considers several factors and impact

Builds upon prior studies

- Elicits public input
- Evaluates multiple alignments







Project History – Identify Project







Lake-Sumter MPO



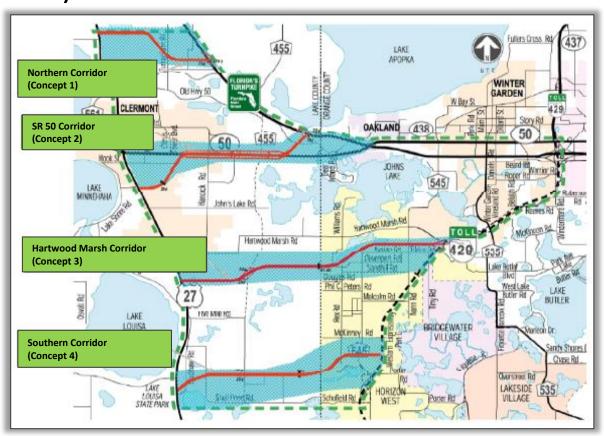
MetroPlan Orlando



Project History – Feasibility Study

SR 408 Western Extension Concept Development and Feasibility Study (2002)

- Four corridors identified in CFX study
- Southern Corridor highlighted





Project History – Feasibility Study

Concept Development and Evaluation Study for a potential SR 429 to US 27 Connector (2007)

- Area south of Hartwood Marsh
 Road and north of US 192
- Three viable corridors
- Corridor C impact on Horizon
 West Town Center

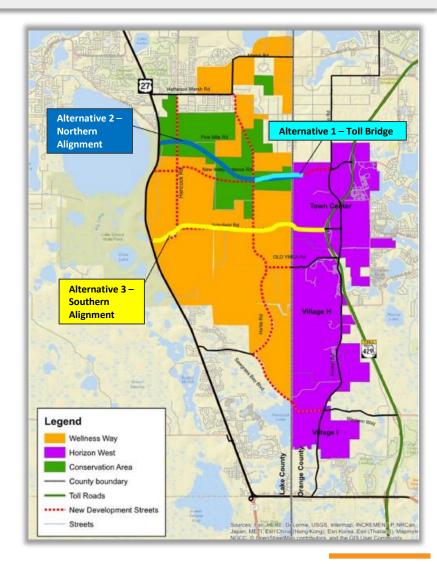




Project History – Feasibility Study

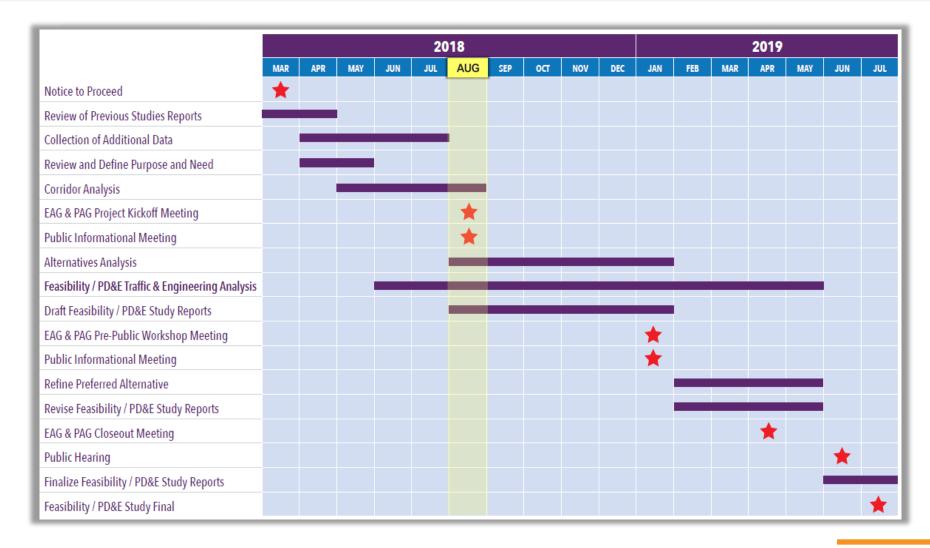
Lake/Orange Connector
Preliminary Traffic & Revenue
Study Report (2017)

- Compared toll revenue opportunities
- Found potential in Southern Alignment
- Prompted current study



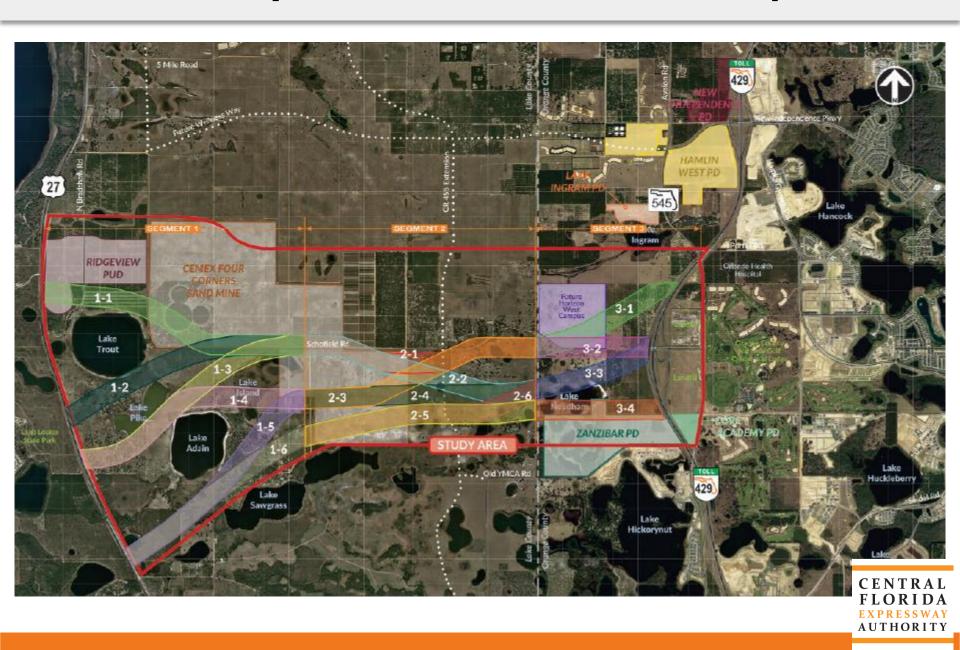


Schedule

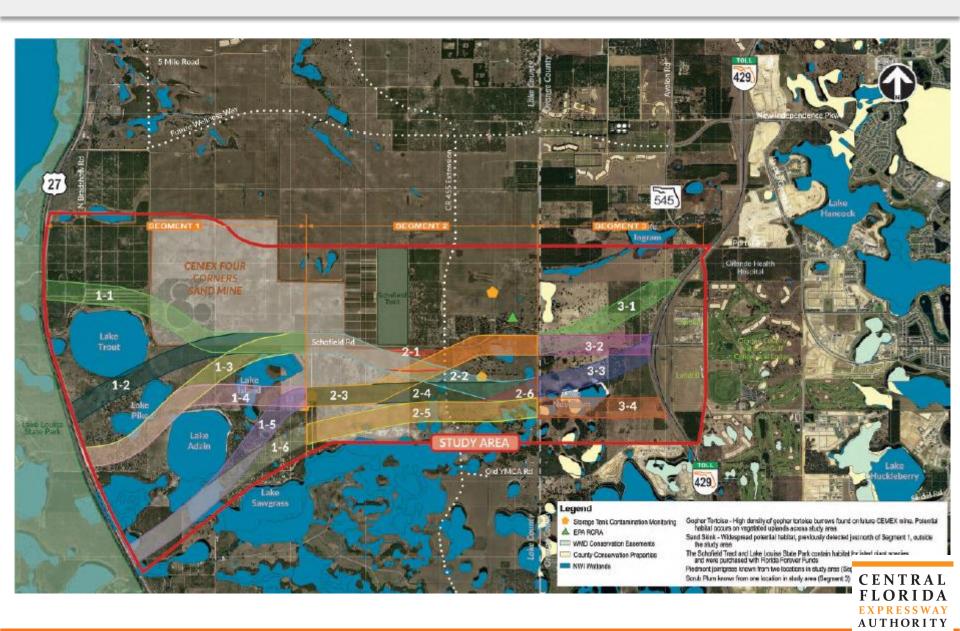




Corridor Analysis - Social Constraints Map



Corridor Analysis - Environmental Constraints Map



Corridor Analysis – Evaluation Criteria

Engineering Evaluation Criteria

Major Utility Conflicts

Geometric Considerations

Floodplain Encroachment

Traffic Considerations

Socio-Economic Evaluation Criteria

Approved Planned Unit Developments
Historical/Archaeological Resources
Parks/Recreational Facilities
Right-of-Way Impacts

Environmental Evaluation Criteria

Wetlands

Wildlife and Habitat

Conservation Lands/Mitigation Banks

Contamination



Corridor Analysis - Public Involvement

Public input opportunities:

- Project Advisory Group meeting
- Environmental Advisory Group meeting
- Stakeholder and agency meetings/presentations
- Public Informational Meeting
- Project website, hotline, Facebook page





Next Steps

Public Informational Meeting - August 30th

Corridor and alternatives analysis

Post presentation & meeting materials



Open Discussion

- The Project Advisory Group (PAG) is a special advisory resource.
- The PAG is comprised of a diverse group of stakeholders that will provide input regarding local needs, concerns and potential physical, natural, social and cultural impacts that will be crucial in the evaluation of corridor and alternative alignments.
- The 2nd PAG meeting is anticipated to occur in early 2019.





For More Information:

Kathy Putnam

Public Involvement Coordinator

Phone: 407-802-3210

Email: LakeOrangeStudy@CFXway.com

www.CFXway.com

