## OSCEOLA/BREVARD COUNTY CONNECTORS STUDY

**SUMMER 2020** 

In March 2020, CFX began a Concept, Feasibility, and Mobility (CF&M) Study of the Osceola/Brevard County Connectors. The study will develop and evaluate transportation alternatives from Osceola County to Brevard County with the goal of connecting to Interstate 95 (I-95). Two corridors, as recommended by the East Central Florida Corridor Task Force, are being analyzed. The Task Force's Corridor D would connect northeast Osceola County to northern Brevard County, while Corridor F would connect northeast Osceola County to central/southern Brevard County. The study will determine if yet-to-be-identified alternatives are feasible from an engineering and environmental standpoint.



### **STUDY AREA** DESCRIPTION

The study area is bound by the planned Osceola Parkway Extension expressway to the west and Interstate 95 (I-95) to the east, a distance of approximately 30 miles. The northern study area boundary, starting on the west, extends along the Osceola and Orange County line, then enters Orange County to intersect with SR 520, west of Nova Road. The southern boundary, starting on the west, runs approximately 2.5 miles south of existing Nova Road eastward to Deer Park Road for approximately 15 miles before it turns south to US 192.



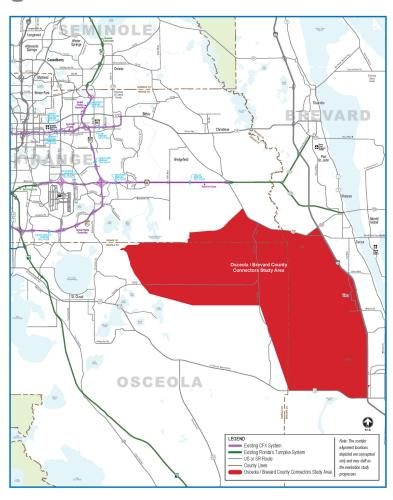
### **STUDY** GOALS

The goals of the Osceola/Brevard County Connectors Study include:

- Identify transportation mobility options.
- Enhance mobility for the area's growing population and economy.
- Provide consistency with local plans and policies.
- Promote regional connectivity.
  - Between Osceola County and northern Brevard County
  - Between Osceola County and central/southern **Brevard County**
- Improve resiliency and enhance evacuation routes.
- Fulfill the East Central Florida Corridor Task Force recommendation on corridors evaluation.



### **STUDY MAP**







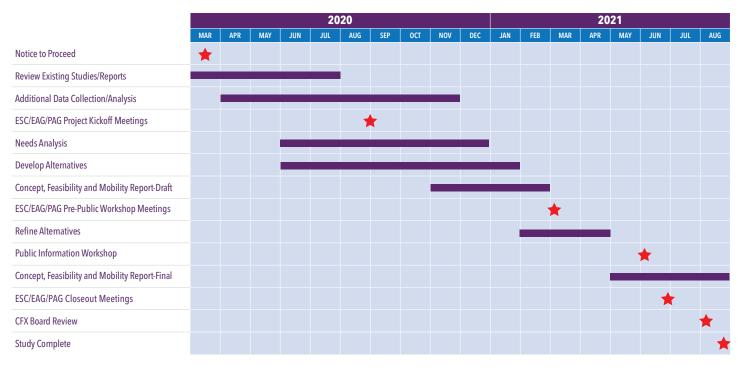
The regional Central Florida Expressway Authority is responsible for the planning, design, construction, operation and maintenance of a 125-mile limited-access expressway system to serve the five-county region. CFX's system includes SR 408 (Spessard L. Holland East-West Expressway), SR 528 (Martin Andersen Beachline Expressway), SR 417 (Central Florida GreeneWay), SR 429 (Daniel Webster Western Beltway), SR 414 (John Land Apopka Expressway), SR 429 (Wekiva Parkway), SR 538 (Poinciana Parkway), State Road 453 and State Road 451.

# OSCEOLA/BREVARD COUNTY CONNECTORS STUDY



## Osceola / Brevard County Connectors Study Schedule

(Subject to Change)



### **VISIT THE STUDY WEBPAGE AT:**

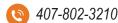
https://bit.ly/3enL9Ll

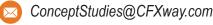


Public involvement and interagency coordination will be an integral part of the assessment process, and opportunities for public participation will be provided. CFX anticipates holding public meetings in Osceola and Brevard counties as part of this study.

#### For more information:

Contact: Kathy Putnam, Public Involvement Coordinator







www.CFXway.com



@DriveEPASS



